

The Meaning of Nature

Clarification for strengthened protection and management

Sophie Justice, Roger Crofts, John E. Gordon and Murray Gray



IUCN WCPA Issues Paper Series No. 5



IUCN WCPA PUBLICATIONS

WCPA publishes a variety of research, including Good Practice Guidelines, Technical Reports, and Technical Notes.

WCPA issues papers are concise and topical. They address policies, challenges and management approaches in protected areas and OECMs, to inform and spark debate. The issues paper will fill a gap in the WCPA portfolio, to allow us to address more policy-related issues that do not fit into the existing series.

For more information on all WCPA publications see: https://www.iucn.org/our-union/commissions/world-commission-protected-areas/our-work/wcpa-publications

For information on publishing with WCPA see: https://www.iucn.org/our-union/commissions/world-commission-protected-areas/our-work/wcpa-publications/publishing-wcpa

Complementary resources are available at: www.30x30.solutions

Contribute to developing capacity for a Protected Planet at: www.protectedplanet.net





International Union for Conservation of Nature IUCN is a membership Union uniquely composed of both government and civil society organisations. It provides public, private and non-governmental organisations with the knowledge and tools that enable human progress, economic development and nature conservation to take place together. Created in 1948, IUCN is now the world's largest and most diverse environmental network, harnessing the knowledge, resources and reach of more than 1,400 Member organisations and around 16,000 experts. It is a leading provider of conservation data, assessments and analysis. Its broad membership enables IUCN to fill the role of incubator and trusted repository of best practices, tools and international standards. IUCN provides a neutral space in which diverse stakeholders including governments, NGOs, scientists, businesses, local communities, Indigenous peoples' organisations and others can work together to forge and implement solutions to environmental challenges and achieve sustainable development. Working with many partners and supporters, IUCN implements a large and diverse portfolio of conservation projects worldwide. Combining the latest science with the traditional knowledge of local communities, these projects work to reverse habitat loss, restore ecosystems and improve people's wellbeing.

iucn.org

IUCN World Commission on Protected Areas

IUCN's World Commission on Protected Areas (WCPA) is the premier network of protected and conserved area expertise, with over 2,800 members in 140 countries. Through these experts, WCPA provides scientific, technical and policy advice, and advocates for systems of marine, freshwater and terrestrial protected areas and other effective area-based conservation measures (OECMs) that result in positive outcomes for biodiversity conservation. WCPA helps governments, Indigenous peoples and local community networks and other agencies to plan protected and conserved areas and integrate them into all sectors by strengthening capacity and investment; and by convening diverse stakeholders to address challenging issues. For over 60 years, IUCN and WCPA have been driving global action on protected and conserved areas.

iucn.org/wcpa

The designation of geographical entities in this publication, and the presentation of the material, do not imply the expression of any opinion whatsoever on the part of IUCN or other participating organizations concerning the legal status of any country, territory, or area, or of its authorities, or concerning the delimitation of its frontiers or boundaries.

The views expressed in this publication do not necessarily reflect those of IUCN or other participating organizations.

IUCN is pleased to acknowledge the support of its Framework Partners who provide core funding: Ministry of Foreign Affairs, Denmark; Ministry for Foreign Affairs, Finland; Government of France and the French Development Agency (AFD); Ministry of Environment, Republic of Korea; Ministry of the Environment, Climate and Sustainable Development, Grand Duchy of Luxembourg; the Norwegian Agency for Development Cooperation (Norad); the Swedish International Development Cooperation Agency (Sida); the Swiss Agency for Development and Cooperation (SDC) and the United States Department of State.

Published by: IUCN, Gland, Switzerland.

Produced by: IUCN WCPA

Copyright: © 2025 IUCN, International Union for Conservation of Nature and Natural Resources

Reproduction of this publication for educational or other non-commercial purposes is authorised without prior written permission from the copyright holder provided the source is fully acknowledged.

Reproduction of this publication for resale or other commercial purposes is prohibited without prior written permission of the copyright holder.

Citation: Justice, S., Crofts, R., Gordon. J.E. & Gray, M. (2025). *The Meaning of Nature:*

Clarification for strengthened protection and management, IUCN WCPA Issues

Paper Series No. 5, Gland, Switzerland: IUCN.

Cover photo: Thermophilic vegetation dependent on the geochemical cocktail from geothermal activity. Waimangu Volcanic Valley Scenic Reserve, IUCN Category III, Rotorua area, North Island, New Zealand© Roger Crofts

Back cover: Vegetation growing in a joint in the local granite bedrock, West Coast National Park, South Africa © Murray Gray

Layout: Nigel Dudley

Contents

Executive Summary	6
Introduction	6
History – How did we get here?	7
What is the abiotic component of nature, why is it important?	9
Biotic – Abiotic Interdependence in Nature	12
Climate Change Resilience	15
Cultural and Spiritual Values of Nature	17
The Great Debate – the Value of Nature	19
Use of non-renewable resources	20
Conclusion	21
Acknowledgements	22
References	22

Executive Summary

"Nature" is a widely used but rarely defined term amongst scientists, policy makers, business leaders and the public. It is at the heart of many important international frameworks and conventions that, in turn, shape national policy and regulation towards the natural environment. Not only is nature often freely used interchangeably with the term "biodiversity", but the abiotic component is also often poorly understood and frequently overlooked.

In a world facing widespread ecosystem degradation, shifting baseline syndrome and unsustainable resource use, overlaid by a changing climate and rising sea levels, stakeholders share a common interest in ensuring that environmental initiatives apply to the whole of nature. The current situation of focusing on the biotic component without consideration of the all-important abiotic features and functions, such as the soil and water and the resulting dynamism and productivity of natural systems, is no longer tenable. The key resources required by biotic systems come directly from abiotic features and processes. Pursuit of aligned biotic and abiotic management and protection, informed by systems thinking and wider temporal insights, can promote stronger ecosystems, building a robust and evolving platform on which all facets of nature can fully function and thrive. As a result, more effective management and protection of the whole of the natural environment will result, alongside a just and sustainable future, in which humans are an integral player. It is therefore recommended that the IUCN definition of nature, as used in the 2024 draft IUCN 20-year Strategic Vision to 2045 (IUCN, 2024), is broadened and strengthened such that nature is defined as "encompassing both the non-living components (i.e. geodiversity) and the living components (i.e. biodiversity) of the natural world". Additionally, it is recommended that the long-standing IUCN definition of nature should be amended to read as follows: "nature refers to biodiversity at genetic, species and ecosystem level, to all the dynamic processes and features of geodiversity, and to all their interactions".

Introduction

Many organisations globally and regionally are mobilised for the stewardship of the natural world. Heightened awareness of shared challenges ranging from climate change, sea-level rise, biodiversity loss, land use change and unsustainable resource use has led to the development of a series of international frameworks and conventions for the protection and restoration of the Earth (UN Framework Convention on Climate Change, Convention on Biological Diversity, UN Convention to Combat Desertification, UN Sustainable Development Goals). In turn, these have triggered cascading regional and national policies, regulations and reporting obligations catalysing this stewardship ambition at ever more local levels. Initiatives to optimise financial flows and economic activity contributing to the conservation and restoration of the natural world have been framed under the terms "natural capital" and "ecosystem services".

"Nature" is a central notion in all these accords and instruments. It is, however, rarely defined by scientists, or in the framework of these conversations (Ducarme & Couvet, 2020). In addition, much of the work addressing the natural world is led in English and built on Western scientific principles and cultural norms.

Politicians, business and thought leaders increasingly talk about sustainability and the natural environment. However, it can be observed that their rhetoric switches seamlessly between the use

of the terms "nature" and "biodiversity". This follows a precedent set by popular and scientific literature as noted by Gray (2018). A new generalised, but incomplete notion of nature is now widely accepted and employed. In this, although the biotic element remains anchored in debate with the use of the term biodiversity, nature's abiotic components are marginalised; in practice their direct connection with the biotic elements goes unrecognised, as does the functional interdependence of bio and geo systems.

It is interesting to consider the sparse definitions of nature used by international bodies. IPBES defines nature as either "the natural world with an emphasis on its living components" or "the natural world, with particular emphasis on biodiversity" (Nature | IPBES Secretariat, n.d.). In contrast, the IUCN position towards nature has evolved over time. Initially IUCN protected areas were defined only as relating to biological conservation (IUCN, 1994). This situation changed in 2008, when the revised Guidelines for applying protected area management categories recognised that geodiversity "is included under the term 'nature conservation' in IUCN's definition of a protected area" (Dudley, 2008, p.66). Confusingly, however, its inclusion as part of the definition of nature is conditional as set out in the definition presented in the same Guidelines: "...nature always refers to biodiversity, at genetic, species and ecosystem level, and often also refers to geodiversity, landform and broader natural values" (Dudley, 2008, p. 9). The 20-year IUCN Strategic Vision submitted for member consultation during 2024 uses a further variation on the definition of nature, such that it encompasses "both the non-living and the living components (i.e. biodiversity) of the natural world". Despite the comparatively inclusive definition of nature, the draft strategy makes no further reference to non-living nature, geodiversity or geoheritage (IUCN, 2024). These documents demonstrate an important but incomplete progress. Interestingly, there is a tacit acceptance of the significance of geodiversity by conservation bodies internationally, including the World Heritage Committee, as has been demonstrated through the recognition of numerous sites solely or substantially for their geological heritage and active geomorphological processes (Figure 1, overleaf).

Increasingly, awareness is being raised about the importance of transdisciplinary systems thinking, given the varied challenges faced by society today (Steffen et al., 2020). This is an approach that is inherent to the geosciences and is built on the understanding of the Earth and its processes, past, present and future, over human and deep timescales. Given that nature fundamentally incorporates biotic and abiotic elements, it is timely to further strengthen its definition such that these two components are systematically present and acknowledged. This will pave the way for a consistent, integrated and holistic position to be established towards the natural world to maximise its protection, conservation and restoration (Gordon et al., 2018; Justice, 2024; Scorpio et al., 2020).

History – How did we get here?

Religious, social and intellectual developments since the Greeks and Romans have incrementally set the scene for the development of Western scientific tradition towards nature (Bowler, 1992). Pivotal thinkers emerging since the 18th century, such as Alexander von Humboldt (1769-1859), James Hutton (1726-1797) and Charles Darwin (1809-1892), produced remarkable observations and theories about the natural world spanning geology, biology, astronomy, meteorology, oceanography and more. Important examples include von Humboldt's use of detailed empirical evidence to describe the relationship between vegetation and the abiotic environment over large






Figure 1: Examples of protected areas recognised wholly or substantially for their geodiversity. **a** Siccar Point Site of Special Scientific Interest, UK. The site vividly demonstrates a 55-million-year discontinuity in the geological record between two different sets of rocks and was discovered by geologist James Hutton in 1788; it supports Hutton's theory of deep time and Earth's long and dynamic geological history © J. Gordon. **b** The Swiss Tectonic Area Sardona, Switzerland, is inscribed on the World Heritage list under criterion viii. A key site for geological research, it has contributed significantly to understanding the dynamics of plate tectonics, continental collision and the formation of the Alps. Image shows a horizontal feature exposed in the landscape; a tectonic structure known as the Glarus thrust. © G. Regolini. **c** Los Glaciares National Park, Argentina, with the largest ice cap outside of Antarctica and Greenland, approximately 2,600 km², associated with a diverse range of geomorphological processes, glacial features and subject to a changing climate. Image shows Laguna Torre © J. Gordon.

spatial scales and in different ecosystems (Schrodt et al., 2019; von Humboldt & Bonpland, 1807). This early natural science tradition firmly excluded the wider value and perception of nature derived from religious and philosophical traditions. Its proponents viewed the whole Earth as a system with many spheres, interconnections and relationships (Figure 2).




Figure 2: Physical Description of the Andes and Neighbouring Regions by A. von Humboldt (von Humboldt & Bonpland,1807). This figure shows how von Humboldt's meticulous observations and illustrations laid the groundwork for understanding the geography, geology and natural history of the region. Courtesy of Peter H. Raven Library/Missouri Botanical Garden (CC BY-NC-SA 4.0).

The application of scientific method to gain a deeper, factual understanding of the world led to intense specialisation within the sciences. Despite this trend, certain scientists maintained a whole-picture perspective, as demonstrated for example by the research of V. Vernadsky (1863-1945) into the influence of biological processes on subsurface geochemistry, or importantly the definition of the ecosystem formulated by Tansley (1935), as a "whole system (in the sense of physics), including not only the organism-complex, but also the whole complex of physical factors forming what we call the environment of the biome – the habitat factors in the widest sense". These cross-disciplinary scientific positions, born through consideration of all aspects of nature, biotic and abiotic, use a systems approach to explore the breadth of relationships and interactions of the natural world.

What is the abiotic component of nature, why is it important?

Abiotic nature can also be referred to as geodiversity, defined as "the natural range (diversity) of geological (rocks, minerals, fossils), geomorphological (landforms, topography, physical processes), soil and hydrological features. It includes their assemblages, structures, systems and

contributions to landscapes" (Gray, 2013). It provides a range of benefits for nature and for people and is considered to have intrinsic, economic, cultural, aesthetic and ecological values (Brilha et al., 2018; Gordon et al., 2018).

For more than fifty years the need to protect and sustainably manage geodiversity has been internationally recognised (Brilha, 2022). It is notable that since the establishment of the Convention on Biological Diversity (CBD) at the Rio Earth Summit in 1992 strong international efforts concerning geodiversity and its conservation have been made (Figure 3, overleaf). Within the IUCN World Commission on Protected Areas, geodiversity has assumed an increasingly important profile since it was officially included within the aims of protected areas in 2008. Conservation of geodiversity featured in a series of World Conservation Congress resolutions in 2008, 2012, 2016 and 2020 (Monge-Ganuzas et al., 2024; Woo et al., 2015). A dedicated WCPA Geoheritage Specialist Group was established in 2013, with a continuing programme of work (Vogel et al., 2018), including development of the Key Geoheritage Area concept (Woo et al., 2022). Furthermore, practical guidelines have been issued by IUCN to help protected and conserved area managers understand and implement the conservation of geoheritage - those parts of geodiversity selected for conservation (Guidelines for geoconservation in protected and conserved areas, Guidelines Series No.31, Crofts et al., 2020). Indeed, the heritage value of geodiversity can be so significant that sometimes it justifies conservation, i.e. geoconservation, even if there is no significant link with biodiversity.

The significant interest in abiotic nature is reflected by an increase in published scientific literature, much of which has been achieved amongst a community of geodiversity, geoheritage and geoconservation specialists (Gray, 2023). It must be stressed that biological conservation measures do not inherently protect geodiversity unless changes to the geodiversity have been identified as a key threat to biodiversity. In general, therefore, existing biological conservation approaches cannot be used as a proxy for achieving geoconservation. Natural heritage conservation and management can differ when decisions are made only from a biotic perspective compared to using a combined biotic and abiotic approach (Justice, 2024). It is also recognised that geoheritage management can be important for ensuring functional links within ecosystems (Crofts, 2019).

A smaller number of publications have appeared in wider circles, which discuss the importance of applying a holistic view of nature, one that includes geodiversity, to strengthen policy and conservation efforts (Gordon et al., 2018; Hunter Jr et al., 1988; Lawler et al., 2015; Matthews, 2014; Tukiainen & Bailey, 2023). Practical methods and metrics for categorising and assessing geodiversity to support comprehensive nature management and policy are being developed (Hjort et al., 2024; Schrodt et al., 2019; Schrodt et al., 2024). The establishment of an international definition of nature, one that incorporates both the biotic and abiotic elements, is an important first step in moving towards integrated nature conservation; an approach that can strengthen contributions to the CBD Kunming-Montreal Global Biodiversity Framework including the 30x30 target for 2030, the Agenda 2030 Sustainable Development Goals and the Paris Agreement on climate change.

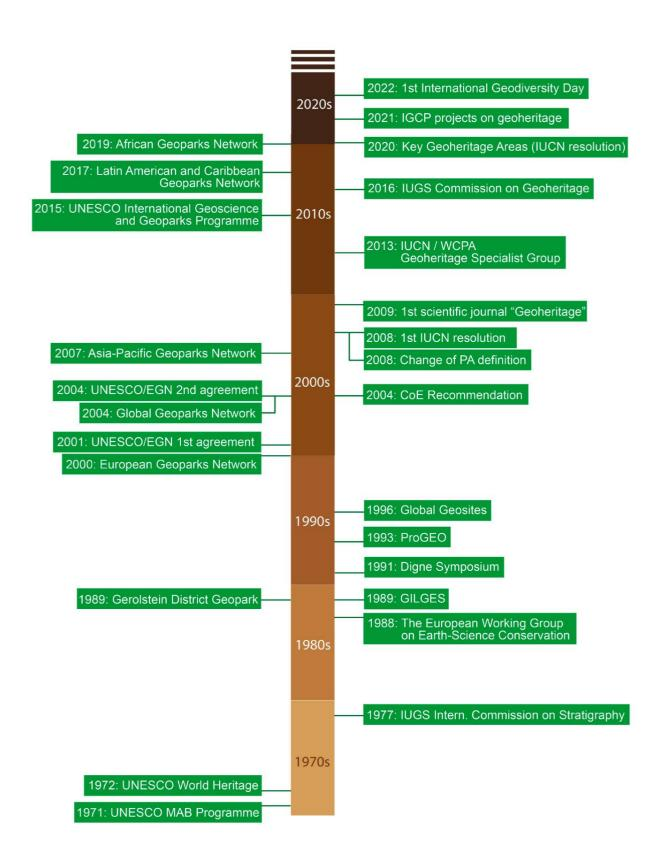


Figure 3: The timeline of major international initiatives related to geoconservation and geoheritage. See Brilha, 2022, (CC BY-NC 4.0) for details.

Biotic – Abiotic Interdependence in Nature

Working from a big-picture, systems perspective, the inherent interdependency of biotic and abiotic nature is well established. This two-way relationship (Lawler et al., 2015; Tukiainen et al., 2023) has been demonstrated to extend back over geological time (Benton, 2009; Hallam, 1974; Salles et al., 2023; Valentine & Moores, 1970) and will continue into the future. A growing number of interdisciplinary research teams are investigating the fundamental relationships between geodiversity and biodiversity.

Geodiversity, for example, supports biodiversity in many ways, such as by shaping climate (at all scales), providing landforms, habitats and niches, controlling the hydrology, determining sediment and nutrient fluxes and through extreme disturbances, such as landslides, creating habitat heterogeneity and impacting community dynamics (Antonelli et al., 2018; Kaskela & Kotilainen, 2017; Opedal et al., 2015). The interdependency can be observed at different scales and timeframes, on land, in wetlands, lakes and rivers but also in the oceans (Harris & Baker, 2020; Salles et al., 2023). Biodiversity is highly controlled by geodiversity notably through energy, water and nutrient availability (Hupp & Osterkamp, 1996; Kozłowska & Rączkowska, 2002). As a consequence, high geodiversity can correlate to high species richness and biological diversity (Hjort et al., 2022; Toivanen et al., 2019). Recent work has further linked trait diversity, another biodiversity metric, to geodiversity (Vernham et al., 2023). There are rare exceptions, such as active volcanic areas which have high geodiversity but low biodiversity, or lowland tropical forests which have high biodiversity yet low geodiversity (Gordon et al., 2022). Figure 4, overleaf, presents examples of geological and geomorphological features that support biodiversity at different scales and in different environmental settings.

Figure 4 (overleaf): Examples of geological and geomorphological features supporting biodiversity at different scales and in different environmental settings. a. Fissures in limestone pavement in Ingleborough National Nature Reserve, England, provide habitat for vascular plants, bryophytes, lichens and insects. b. Qegertarsuag (Disko Island), West Greenland, is dominated by Palaeocene basalt mountains, plateaux and glacial valleys with moraines, glacial outwash and talus slopes, which support herb, shrub, heath, fellfield and snow patch vegetation on soils underlain by permafrost and subject to solifluction and frost disturbance. c. A huge range in altitude and geology supports a variety of ecosystems in the Grand Canyon, USA, from riverine to boreal and pine forests, plus juniper woodland and deserts. d. Table Mountain National Park, South Africa forms part of the globally important Cape Floristic Region. Geology, topography and climate have played an important role in the evolution of fynbos vegetation mainly developed on nutrient-poor, acidic soils derived from sandstone rocks. e. Getbol, Korean Tidal Flats World Heritage Site is a superb example of island-type tidal flats in SW Korea, where geological, oceanographic and climatic conditions have enabled the development of diverse coastal sedimentary systems that support numerous endemic species of flora and fauna and provide critical habitats for migratory birds. f. The Rwenzori Mountains National Park and World Heritage Site is of outstanding importance for the altitudinal zonation of vegetation. It comprises a block of Precambrian metamorphosed crystalline rocks uplifted above the plains during the formation of the Western (Albertine) Rift Valley in the Late Pliocene. High precipitation, cloud cover and humidity, in conjunction with the mainly acidic soils and altitudinal range of topography, support the richest montane flora in Africa, including giant heathers, groundsels and lobelias. g. The granite inselberg of Mount Chudalup, in D'Entrecasteaux National Park, Western Australia, rises above a coastal plain covered in blown sand, sedge and heathlands. Karri and marri woodland on loamy soils formed from weathered granite around the base of the inselberg is succeeded by peppermints, grass trees, snottygobbles, banksias and sheoaks on sandier soils on the lower slopes and by numerous species of mosses, lichens and liverworts on the upper slopes. h. The volcanic landscape of the Fjallabak Nature Reserve, southern Iceland, includes the partly moss covered Laugahraun lava field and provides specialised habitats for thermophilic bacteria and archaea associated with geothermal activity. From Gordon et al., 2022. Images a, d, e, f, g @ John Gordon; b, c, h @ Joseph Bailey (CC BY-SA 4.0).



Biotic nature by turn transforms the geosphere. For example, biogeomorphological studies examine ecological and geomorphological interactions to address questions such as the geomorphological signature of life, or indeed the importance of biodiversity to landscape evolution

and vice versa (Viles, 2020). One significant example is the great oxygenation event ~2.4 billion years ago when O₂ rose to permanent prominence in the atmosphere and surface ocean (Olejarz et al., 2021). Driven by cyanobacterial photosynthesis, it completely changed chemical interactions with Earth substrates and transformed weathering, deposition and the availability of elements for biotic nature (e.g., the formation of red beds), as well as giving rise to an incredible diversity of minerals in oxidised form (Hazen, 2010). At a different scale, within the modern environment, plants can generate strong soil heterogeneity through their chemical signatures (Waring et al., 2015).

Soil is an excellent example of a natural asset that is both biotic and abiotic. The abiotic geochemical processes that transform the base materials of rocks and sediments into soil provide habitats for the development of microorganisms, such as mycorrhiza, as well as the basis for plant growth (Bockheim, 2014; Darmody et al., 2004; Hulshof & Spasojevic, 2020). Furthermore, soil health in itself is assured not only by soil-living organisms, but also by animals with other behaviours, such as browsing and grazing (Schmitz et al., 2018).

The profound links between biotic and abiotic nature are the basis for integrated conservation approaches, such as that founded on the Conserving Nature's Stage or "CNS" concept (Beier et al., 2015; Gordon et al., 2022). CNS is a metaphor for the interlinked, interdependent relationship between geodiversity as the stage, scenery and props upon which the many actors of biodiversity perform. The play is only a success because the stage and the actors are an ensemble, as is the case for geodiversity and biodiversity in nature. These interdependencies are central to the CNS concept which is advocated as the basis for a coarse-filter approach for conserving biodiversity (Beier et al., 2015; Miller et al., 2024), but which by extension offers a holistic approach for conservation of geodiversity and biodiversity recognising the connections across a range of scales from global to local (Bailey et al., 2017; Tukiainen et al., 2017; Zarnetske et al., 2019). While species and communities may change, conserving geodiversity and making space for natural processes that enhance landscape heterogeneity enhances opportunities for biodiversity to adapt or relocate under both current and future climates (see below). However, it is essential to underline that Nature's stage in CNS is far from static; geodiversity gives rise to incredible variations in physical environments and fluxes over space and time, responding to geomorphological processes and disturbance regimes of different magnitudes and frequencies, which contribute to landscape heterogeneity and ecosystem functioning (Brazier et al., 2012; Cienciala, 2024).

Since the emergence of the concept of CNS, a large body of research work has not only established the wealth of connections between biotic and abiotic nature, but also the potential of the CNS approach for enhanced nature conservation (Miller et al., 2024).

The argument for applying an integrated approach to nature is further confirmed through the impact of initiatives such as UNESCO Global Geoparks (UGGps), established by UNESCO and the Global Geoparks Network in 2015. This young UNESCO designation applies to regions whose sites and landscapes of international geological significance are the motor for natural, cultural and intangible heritage conservation, education and sustainable development (UNESCO Global Geoparks | UNESCO, n.d.). Although not systematically considered to be protected areas in the strict sense of the IUCN definition, UNESCO Global Geoparks integrate geodiversity throughout their workstreams and are regions where holistic nature conservation and management approaches are successfully applied (Justice, 2024). Other traditional protected area approaches,

such as mixed World Heritage listings under criterion (viii) with criterion (ix) and/or criterion (x), also underscore the value of taking an integrated view of nature.



Figure 5: The dynamic landscape of Lac Darbon where a glacial cirque and recent rock falls form a mosaic of habitats, Chablais UNESCO Global Geopark, France. © Sophie Justice

Although the importance of geodiversity in nature is well documented in scientific literature and demonstrated in emerging examples, its systematic introduction into nature policy and conservation methods is still to be achieved (Matthews, 2014; Tukiainen & Bailey, 2023), for example in relation to the development and use of Nature-based Solutions (NbS). This approach integrates people and nature and is defined by IUCN as "actions to protect, sustainably manage and restore natural or modified ecosystems, which address societal challenges (e.g. climate change, food and water security or natural disasters) effectively and adaptively, while simultaneously providing human well-being and biodiversity benefits" (Cohen-Shacham et al., 2016). Working with an ecosystem approach and drawing on Earth's natural processes, projects designed using NbS are lauded for their success in reducing costs and providing longer-term solutions than traditional hard engineering, whilst also delivering biodiversity gains. Although full consultation around a scheme may determine its on-balance benefits, the role of geodiversity in some large-scale projects appears little considered in site assessments, particularly in the downstream effects, for example of sand, silt and gravel sourcing (Staudt et al., 2021). Labelled "mega-nourishment" projects, coastal protection is achieved by extracting millions of cubic metres of non-renewable material from the seabed, or on land, which has permanent impacts on sourcesite integrity and dynamics (Herman et al., 2021). These examples further underscore that a holistic approach towards nature is crucial.

Climate Change Resilience

Modification of the natural environment in response to modern climate change is already being observed (IPCC, 2021). From a biotic perspective, community compositions and species ranges are impacted, as too are ecosystems. Concerning the abiotic element, climate change is altering sedimentary and geomorphic processes; although widespread measurement of the effects remains challenging, it is already well documented in the cryosphere (East et al., 2022; IPCC, 2019). Given that a healthy and diverse geosphere can foster a healthy and diverse biosphere, and vice versa,

application of an integrated understanding of nature for conservation and management should result in the highest possible natural diversity and thus greatest resilience to change (Anderson et al., 2014, 2023; Dudley, 2008; Knudson et al., 2018; Theobald et al., 2015). The IUCN best practice guidelines "Applying Protected Area Management Categories, N° 21" includes information on planning for climate change (Dudley, 2008). In this context, advice is given to protected area managers to connect protected areas through corridors and networks in order to facilitate the movement of species. Frequently these corridors are abiotic components of nature, such as topographic relief, structural and lithological features, or geomorphological systems and hydrological systems. The guidelines further call to use a greater biogeographical range when establishing a protected area, where biogeography is inherently linking the biotic and abiotic. Hence using a holistic notion of nature to inform management decisions can systematically increase climate resilience (Sanderson et al., 2015). This is essentially founded on a CNS approach in which the physical template (geodiversity) forms the foundations of most habitats in terrestrial and marine environments (Beier et al., 2015). As species and community compositions shift in response to climate change, conserving areas of high geodiversity and specific niches (e.g., hot springs and limestone pavements), and maintaining the geomorphological processes that enhance landscape heterogeneity, will help to sustain robust protected area networks. These should provide suitable environmental mosaics and corridors to assist the adaptive capacity and hence resilience of biodiversity in the face of climate change (Anderson et al., 2014, 2023; Gross et al., 2017; Theobald et al., 2015). Such an approach involves planning for change and a shift from short-term preservation to protecting areas with a high probability of harbouring high biodiversity in the future. It can help inform the design and management of protected area networks under changing climate, including identification of gaps or biases and localities for new protected areas as species ranges change (Miller et al., 2024; Zhu et al., 2021).



Figure 6: Glacier retreat resulting from climate change provides new habitats and space for the spread of native tree and shrub species, particularly birch and willow, on expanding glacier forefields. © John Gordon.

A region with high geodiversity provides a mosaic of niches and habitats, that can be further multiplied by seasonal fluctuations of abiotic processes or extreme events within the same location

(Parks & Mulligan, 2010). Areas of high abiotic diversity can therefore contribute to the resilience and adaptation of biodiversity to climate change by providing environmental connections or climate refugia (Hjort et al., 2015). Likewise, faced with extreme winds, changing precipitation patterns or floods, the resilience of the geosphere can be strengthened by biological diversity, for example through the resistance to coastal erosion provided by mangroves (Menéndez et al., 2020). Furthermore, integrated conservation can ensure that organic soils, peat, and coastal and marine ecosystems and sedimentary systems continue to play an important function in climate regulation through their role in carbon sequestration and storage (Atwood et al., 2020; Beaulne et al., 2021; Beaumont et al., 2014; Smeaton et al., 2021).

Cultural and Spiritual Values of Nature

The separation of people and nature observed in Western civilisation has generally not occurred in other world cultures. However, Western traditions have influenced international management practices, and the institutional need to reconcile cultural and natural conservation is recognised in IUCN Resolution 033 (2013). Not only does IUCN explicitly represent nature as a whole, as evidenced by the title of the organisation, so too is recognition of the fundamental contribution brought by the views and practices of many Indigenous Peoples towards the natural world, that fall outside the bounds of traditional conservation ecology (Verschuuren et al., 2021). It may be argued that the ambition to develop stronger links between culture and nature can be accelerated by using a fully comprehensive definition of nature, that embraces the importance of non-living diversity (Ducarme & Couvet, 2020). For example, many natural features such as rock outcrops and caves have sacred values and cultural meanings (Crofts et al., 2020; Kiernan, 2015), while many also have been sources of inspiration for art, literature and poetry and provided the foundation for landscape character and people's sense of place (Gordon, 2018; Reynard & Giusti, 2018)..







Figure 7: Geodiversity supports huge spiritual and cultural values, often in areas also famous for their biodiversity. Pictures show Sulaiman Too sacred mountain and World Heritage site in the middle of the city of Osh, Kyrgyzstan, petroglyphs in Nyaka National Park, Malawi (both © Equilibrium Research) and a fossil animal, *Dickinsonia*, at Nilpena fossil site, Ediacara Conservation Park, South Australia, © Graeme Worboys.

Reflected by economic, social, religious and philosophical approaches, the complex, intertwined integrity of nature remains intact in the majority of worldviews; a holistic relationship that is echoed by the majority of world languages. Around the Earth, the intrinsic value of nature and its profound spiritual and cultural significance are firmly built on both abiotic and biotic elements. Interestingly, the IUCN protected area category III for "natural monuments" includes not infrequently both geographical or geological features (e.g., rock outcrops) and sacred natural sites. Further examples are provided in the table below demonstrating imbricated heritage recognition:

		Heritage	
Site	Geological	Biological	Cultural and Spiritual
Kilimanjaro National Park, Tanzania World Heritage Natural Site.	Diverse abiotic heritage. Largest freestanding mountain in the world, a stratovolcano, last active in the Pleistocene. Ice- core records of climate change.	Large-scale ecological processes with characteristic ecosystems including rare and endemic species.	The traditional Chagga religion posits that the sacred spirit Ruwa, is embodied by the mountain and the sun, and pervades all aspects of the world including plants and animals (Clack, 2011).
Uluru-Kata Tjuta National Park, Australia World Heritage Cultural, Traditional, Aesthetic, Geological Site.	The sandstone monolith of Uluru and the conglomerate domes of Kata Tjuta, rise abruptly above the surrounding sandplains and woodland. The inselbergs are outstanding examples of tectonic, geochemical and geomorphic processes and reflect the age, and relatively stable nature, of the Australian continent. Uluru and Kata Tjuta are surrounded by red sand dunes, sand plains and alluvium deposits.	The main species found in Uluru and Kata Tjuta are Puli-ili (native fig), Arnguli (plum bush) and Mintjingka (native fuchsia). These can be found in common habitats within the reserve, such as Puti (woodlands) and Karu (creek beds and gullies). Vulnerable or rare flora and fauna include Cymbopogon dependens (native lemongrass), Delam pax (legless lizard) and Egernia kintorei (Great Desert skink).	This iconic sacred site is an integral part of local Anangu cultural and spiritual traditions, creation stories and customary law (Tjukurpa). The Tjukurpa is an outstanding example of traditional law and spirituality and reflects the relationships between people, plants, animals and the physical features of the land.
Majella National Park, Italy UNESCO Global Geopark.	Mountains constituted by an imbricate fan of thrust sheets transported towards the Adriatic between about 5.5 Ma and the early Pleistocene (1.8 Ma). Made up of Mesozoic-Tertiary platform-and-basinderived carbonate sequences capped by siliciclastic flysch deposits, the rocks, sedimentary structures and fossil content attest a long period of sedimentation in warm, shallow, marine environments, as in the present-day Bahamas and Persian Gulf.	An important biodiversity refuge with over 78% of the species of mammals (except Cetaceans) living in Abruzzo, and over 45% of the Italian species. With more than 2000 floristic species, the Park hosts 65% of the flora of the Abruzzo region, 37% of the flora of Italy and 22% of European species. Vegetation in Majella is divided into several distinct forest types. Each forest type has characteristic tree species composition.	A sacred mountain area since time immemorial, characterised by a layered cultural and spiritual heritage shaped by humanenvironment interaction. Spiritual significance is attributed to the entire Majella Massif as well as to smaller features, especially grottos. Many caves were used already in pre-Christian times as dwellings, burials, worship sites, and shelters for mobile pastoralism (transhumance). After Christianisation, they have been revered as hermitages and sites of divine apparitions.

Recognition of the importance of Indigenous People's knowledge of, cohabitation with, and contribution to nature has been acknowledged and, for example, is actively being used to shape responses to biodiversity loss and climate change (Pontifical Academy of Sciences and the Pontifical Academy of Social Sciences, 2024). Equally, approaches to the conservation of abiotic sites can be diversified and strengthened by including Indigenous communities in protected area management, as demonstrated in the recent inscription of Anticosti Island, Quebec, Canada, on the World Heritage list (UNESCO World Heritage Centre, n.d.). Examples provided by Verschuuren et al. (2021) and Brierley et al. (2023) illustrate how cultural and spiritual approaches to both biotic and abiotic nature by Indigenous Peoples can contribute through adapted governance structures to stronger natural heritage management.

Of fundamental importance, however, are the benefits that an integrated approach to nature can bring to the world's population, contributing to a just future for humanity, notably for those most in need. Robust environmental protection of the environment and effective climate change resilience developed on an integrated biotic-abiotic approach to nature can increase the impact of responses under the United Nations 17 Sustainable Development Goals which seek to end poverty, protect the planet, and ensure that by 2030 all people enjoy peace and prosperity (Gill & Smith, 2021; United Nations, n.d.).

The Great Debate – the Value of Nature

Outside the natural sciences and conservation arena, governments and the private sector, for example, have started to work with nature, adopting the concepts of natural capital (Helm, 2015) and ecosystem services (Costanza et al., 1997; Ehrlich & Mooney, 1983) to quantify nature and its services for humanity. Ascribing an economic value to nature has improved its visibility and integration by varied parties such as the European Commission, the World Bank, nongovernmental organisations and increasingly corporates (European Commission, n.d.; World Bank, n.d.). This in turn has led to nature being introduced into sustainable reporting initiatives worldwide, for example by the International Accounting Standards Board, the European Financial Reporting Advisory Group or the US Securities and Exchange Commission. This development has focused the attention of the financial and business sector on nature, built around interpretations of its direct or indirect economic value (United Nations Environment Programme, 2023). Using AI to process big data, sophisticated commercial assessments are being made of direct and indirect stakeholder interaction with the natural world. These valuations are inherently sensitive to the assumptions used to represent nature, which underscores the importance that all parties - governments, conservationists, and business - work with a common definition of nature. This is crucial given that private sector decisions can provoke significant capital flows with direct impacts, positive and negative, on the natural world.

Within academic circles it is considered that natural capital generally includes abiotic nature (Gray, 2018) and, in contrast, the notion of ecosystem services is developed principally around biotic nature (Brilha et al., 2018). However, in practice in the public and private sectors both approaches generally emphasise the biotic element of nature (Capitals Coalition, n.d.; S&P Global, 2024), to the exclusion of the abiotic.

Use of non-renewable resources

Non-renewable abiotic resources are used abundantly to fuel economic growth; for example, the current drive toward a sustainable, low-carbon future relies heavily on the use of rare earth elements. In 2022 the United Nations Environment Programme reported that 50 billion tons of sand and gravel are mined or extracted each year (UNEP, 2022), which exceed rates of natural replenishment (Hackney et al., 2021; Peduzzi, 2014). International resolutions have been established to address this consumption and its ecosystem impacts (IUCN, 2020; United Nations Environment Assembly, 2022). However, intense use of non-renewable resources continues (Chase-Lubitz, 2024).

Another component of geodiversity, groundwater, is managed to support human activity. Generalised, persistent subsidence due to anthropogenic action, notably extraction, is well documented (Karegar et al., 2016), with studies identifying impacts on biodiversity, economy, and society (Keith et al., 2020; United Nations Environment Assembly, 2022). Degradation of biotic communities, such as grassland ecosystems, can influence the quality of groundwater (Guo & Chen, 2024). The incursion of saline waters, loss of aquifer storage capacity, habitat loss, rising sea level as well as exposure to extreme weather events can have far-reaching and persistent consequences on ecosystems and biodiversity. Earth system assessments do not incorporate this type of driver (Ohenhen et al., 2023). An integrated definition of nature would support a more comprehensive approach to investigate and understand the natural world and wise use of non-renewable resources.




Figure 8: Sanqingshan UNESCO Global Geopark and natural World Heritage site, Jiangxi Province, China, is noted for its granite pillars and peaks, forested slopes and aesthetic and atmospheric qualities. It supports a rich biodiversity and cultural heritage interests. © John Gordon.

Conclusion

Advances are being made in the conservation and management of biodiversity and ecosystems, as well as in environmental education outside technical and academic realms. This is demonstrated by the general progress made towards the Global Biodiversity Framework and the 2030 30x30 goal (Gurney et al., 2023). However, an integrated definition of nature, where both geodiversity and biodiversity are systematically included, would strengthen the whole-ecosystem approach to conservation, to improve not only conservation outcomes, but also wider positive environmental and societal outcomes on land and in the oceans.

Recommendation for a revised definition of nature

In anticipation of future climatic and other anthropogenic stresses, a stronger functionally integrated Earth system can offer greater opportunity for all of nature to persist. It is essential that our reference for the environment is updated and that all stakeholders define nature such that it "refers to biodiversity at genetic, species and ecosystem level, to all the dynamic processes and features of geodiversity, and to all their interactions"; and in shortened form building on the definition used in the 2024 draft IUCN 20-year Strategic Vision to 2045, that nature is defined as "encompassing both the non-living components (i.e. geodiversity) and the living components (i.e. biodiversity) of the natural world".

Acknowledgements

Many thanks to the two reviewers of this paper, José Brilha and Joseph J. Bailey, for their constructive remarks for the improvement of the manuscript, and to Nigel Dudley for his support and guidance for the publication of this paper.

References

Anderson, M. G., Clark, M., Olivero, A. P., Barnett, A. R., Hall, K. R., Cornett, M. W., Ahlering, M., Schindel, M., Unnasch, B., Schloss, C., & Cameron, D. R. (2023). A resilient and connected network of sites to sustain biodiversity under a changing climate. *Proceedings of the National Academy of Sciences*, *120*(7), e2204434119. https://doi.org/10.1073/pnas.2204434119

Anderson, M. G., Clark, M., & Sheldon, A. O. (2014). Estimating climate resilience for conservation across geophysical settings. *Conservation Biology*, 28(4), 959–970. https://doi.org/10.1111/cobi.12272

Antonelli, A., Kissling, W. D., Flantua, S. G. A., Bermúdez, M. A., Mulch, A., Muellner-Riehl, A. N., Kreft, H., Linder, H. P., Badgley, C., Fjeldså, J., Fritz, S. A., Rahbek, C., Herman, F., Hooghiemstra, H., & Hoorn, C. (2018). Geological and climatic influences on mountain biodiversity. *Nature Geoscience*, *11*(10), 718–725. https://doi.org/10.1038/s41561-018-0236-z

Atwood, T. B., Witt, A., Mayorga, J., Hammill, E., & Sala, E. (2020). Global patterns in marine sediment carbon stocks. *Frontiers in Marine Science*, 7, 165. https://doi.org/10.3389/fmars.2020.00165

Bailey, J. J., Boyd, D. S., Hjort, J., Lavers, C. P., & Field, R. (2017). Modelling native and alien vascular plant species richness: At which scales is geodiversity most relevant? *Global Ecology and Biogeography*, *26*(7), 763–776. https://doi.org/10.1111/geb.12574

Beaulne, J., Garneau, M., Magnan, G., & Boucher, É. (2021). Peat deposits store more carbon than trees in forested peatlands of the boreal biome. *Scientific Reports*, *11*(1), 2657. https://doi.org/10.1038/s41598-021-82004-x

Beaumont, N. J., Jones, L., Garbutt, A., Hansom, J. D., & Toberman, M. (2014). The value of carbon sequestration and storage in coastal habitats. *Estuarine, Coastal and Shelf Science*, *137*, 32–40. https://doi.org/10.1016/j.ecss.2013.11.022

Beier, P., Hunter, M. L., & Anderson, M. (2015). Conserving nature's stage. *Conservation Biology: The Journal of the Society for Conservation Biology*, 29(3), 613–617.

Benton, M. J. (2009). The Red Queen and the Court Jester: Species diversity and the role of biotic and abiotic factors through time. *Science*, *323*(5915), 728–732.

Bockheim, J. G. (2014). *Cryopedology*. Springer Cham. https://link.springer.com/book/10.1007/978-3-319-08485-5

Bowler, P. J. (1992). The Fontana history of environmental sciences. Fontana Press, London.

Brazier, V., Bruneau, P. M. C., Gordon, J. E., & Rennie, A. F. (2012). Making space for nature in a changing climate: The role of geodiversity in biodiversity conservation. *Scottish Geographical Journal*, *128*(3–4), 211–233. https://doi.org/10.1080/14702541.2012.737015

Brierley, G. J., Hikuroa, D., Fuller, I. C., Tunnicliffe, J., Allen, K., Brasington, J., Friedrich, H., Hoyle, J., & Measures, R. (2023). Reanimating the strangled rivers of Aotearoa New Zealand. *WIREs Water*, *10*(2), e1624. https://doi.org/10.1002/wat2.1624

Brilha, J. (2022). Celebrating 50 years of global initiatives promoting geoconservation and geological heritage. *Parks Stewardship Forum*, *38*(1), 31–38. https://doi.org/10.5070/P538156111

Brilha, J., Gray, M., Pereira, D. I., & Pereira, P. (2018). Geodiversity: An integrative review as a contribution to the sustainable management of the whole of nature. *Environmental Science & Policy*, 86, 19–28. https://doi.org/10.1016/j.envsci.2018.05.001

Capitals Coalition. (n.d.). *High-level business actions on nature*. Capitals Coalition. Retrieved 4 May 2024, from https://capitalscoalition.org/business-actions/

Chase-Lubitz, J. (2024). The Maldives is expanding its territory by dredging up sediment from the ocean floor. But scientists say such reclamation can harm marine ecosystems and make the country more vulnerable to rising seas. *Nature*, 628(8009), 704–708.

Cienciala, P. (2024). A case for stronger integration of physical landscape processes in conservation science and practice. *Conservation Biology*, 38(3), e14229. https://doi.org/10.1111/cobi.14229

Clack, T. (2011). Thinking through memoryscapes: Symbolic environmental potency on Mount Kilimanjaro, Tanzania. In: T. Myllyntaus (Ed.), *Thinking through the environment: green approaches to global history* (pp.115-134). White Horse Press, Cambridge.

https://www.academia.edu/1395639/Thinking_Through_Memoryscapes_Symbolic_Environmental_Potency_on_Mount_Kilimanjaro_Tanzania

Cohen-Shacham, E., Walters, G., Janzen, C., & Maginnis, S. (Eds.). (2016). *Nature-based solutions to address global societal challenges*. IUCN, Gland. https://doi.org/10.2305/IUCN.CH.2016.13.en

Costanza, R., d'Arge, R., de Groot, R., Farber, S., Grasso, M., Hannon, B., Limburg, K., Naeem, S., O'Neill, R. V., Paruelo, J., Raskin, R. G., Sutton, P., & van den Belt, M. (1997). The value of the world's ecosystem services and natural capital. *Nature*, *387*(6630), 253–260. https://doi.org/10.1038/387253a0

Crofts, R. (2019). Linking geoconservation with biodiversity conservation in protected areas. *International Journal of Geoheritage and Parks*, 7(4), 211–217. https://doi.org/10.1016/j.ijgeop.2019.12.002

Crofts, R., Gordon, J. E., Brilha, J., Gray, M., Gunn, J., Larwood, J., Santucci, V. L., Tormey, D., & Worboys, G. L. (2020). *Guidelines for geoconservation in protected and conserved areas*. Best Practice Protected Area Guidelines Series No. 31. IUCN, Gland. https://doi.org/10.2305/IUCN.CH.2020.PAG.31.en

Darmody, R. G., Thorn, C. E., Schlyter, P., & Dixon, J. C. (2004). Relationship of vegetation distribution to soil properties in Kärkevagge, Swedish Lapland. *Arctic, Antarctic, and Alpine Research*, *36*(1), 21–32. https://doi.org/10.1657/1523-0430(2004)036[0021:ROVDTS]2.0.CO;2

Ducarme, F., & Couvet, D. (2020). What does 'nature' mean? *Palgrave Communications*, 6(1), 14. https://doi.org/10.1057/s41599-020-0390-y

Dudley, N. (Ed.). (2008). Guidelines for applying protected area management categories. IUCN, Gland.

East, A. E., Warrick, J. A., Li, D., Sankey, J. B., Redsteer, M. H., Gibbs, A. E., Coe, J. A., & Barnard, P. L. (2022). Measuring and attributing sedimentary and geomorphic responses to modern climate change: Challenges and opportunities. *Earth's Future*, *10*(10), e2022EF002983. https://doi.org/10.1029/2022EF002983

Ehrlich, P. R., & Mooney, H. A. (1983). Extinction, substitution, and ecosystem services. *BioScience*, *33*(4), 248–254. https://doi.org/10.2307/1309037

European Commission. (n.d.). *ENVIRONMENT - Accounting for natural capital—Recognising the contribution of nature to human welfare and well-being*. Retrieved 4 May 2024, from https://ec.europa.eu/newsroom/env/items/661981/

Gill, J. C., & Smith, M. (Eds.). (2021). *Geosciences and the Sustainable Development Goals*. Springer International Publishing, Cham. https://doi.org/10.1007/978-3-030-38815-7

Gordon, J. E. (2018). Geotourism and cultural heritage. In: R. Dowling & D. Newsome (Eds.), *Handbook of Geotourism* (pp. 61–75). Edward Elgar Publishing, Cheltenham. https://china.elgaronline.com/edcollchap/edcoll/9781785368851.00013.xml

Gordon, J. E., Bailey, J. J., & Larwood, J. G. (2022). Conserving nature's stage provides a foundation for safeguarding both geodiversity and biodiversity in protected and conserved areas. *Parks Stewardship Forum*, 38(1), 46–55. https://doi.org/10.5070/P538156118

Gordon, J. E., Crofts, R., & Díaz-Martínez, E. (2018). Geoheritage conservation and environmental policies: Retrospect and prospect. In E. Reynard & J. Brilha (Eds.), *Geoheritage. Assessment, protection and management* (pp. 213–235). Elsevier, Amsterdam.

Gray, M. (2013). *Geodiversity: Valuing and conserving abiotic nature* (2nd edition). Wiley-Blackwell, Chichester.

Gray, M. (2018). The confused position of the geosciences within the "natural capital" and "ecosystem services" approaches. *Ecosystem Services*, *34*, 106–112.

Gray, M. (2023). Some observations and reflections on geodiversity, the oft-forgotten half of nature. *Geological Society, London, Special Publications*, 530(1), 13–29. https://doi.org/10.1144/SP530-2022-100

Gross, J. E., Woodley, S., Welling, L. A., & Watson, J. E. M. (Eds.). (2017). *Adapting to Climate Change: Guidance for protected area managers and planners*. IUCN, Gland. https://doi.org/10.2305/IUCN.CH.2017.PAG.24.en

Guo, Y. & Chen, Y. (2024). A Review of the Impact of Grazing on Grassland Ecosystems: Research Progress and Prospects. *Advances in Resources Research*, *4*(3), 455-473. https://doi.org/10.50908/arr.4.3 455.

Gurney, G. G., Adams, V. M., Álvarez-Romero, J. G., & Claudet, J. (2023). Area-based conservation: Taking stock and looking ahead. *One Earth*, 6(2), 98–104. https://doi.org/10.1016/j.oneear.2023.01.012

Hackney, C. R., Vasilopoulos, G., Heng, S., Darbari, V., Walker, S., & Parsons, D. R. (2021). Sand mining far outpaces natural supply in a large alluvial river. *Earth Surface Dynamics*, 9(5), 1323–1334. https://doi.org/10.5194/esurf-9-1323-2021

Hallam, A. (1974). Changing patterns of provinciality and diversity of fossil animals in relation to plate tectonics. *Journal of Biogeography*, 1(4), 213–225. https://doi.org/10.2307/3038117

Harris, P. T., & Baker, E. (Eds.). (2020). *Seafloor Geomorphology as Benthic Habitat. GeoHAB Atlas of Seafloor Geomorphic Features and Benthic Habitats*. Elsevier, Amsterdam. https://doi.org/10.1016/B978-0-12-814960-7.00068-3

Hazen, R. M. (2010). Evolution of minerals. Scientific American, 302(3), 58-65.

Helm, D. (2015). *Natural Capital. Valuing the Planet*. Yale University Press, New Haven. https://doi.org/doi:10.12987/9780300213942

Herman, P. M. J., Moons, J. J. S., Wijsman, J. W. M., Luijendijk, A. P., & Ysebaert, T. (2021). A meganourishment (sand motor) affects landscape diversity of subtidal benthic fauna. *Frontiers in Marine Science*, 8, 643674. https://doi.org/10.3389/fmars.2021.643674

Hjort, J., Gordon, J. E., Gray, M., & Hunter Jr, M. L. (2015). Why geodiversity matters in valuing nature's stage. *Conservation Biology*, *29*(3), 630–639.

Hjort, J., Seijmonsbergen, A. C., Kemppinen, J., Tukiainen, H., Maliniemi, T., Gordon, J. E., Alahuhta, J., & Gray, M. (2024). Towards a taxonomy of geodiversity. *Philosophical Transactions of the Royal Society A: Mathematical, Physical and Engineering Sciences*, *382*(2269), 20230060. https://doi.org/10.1098/rsta.2023.0060

Hjort, J., Tukiainen, H., Salminen, H., Kemppinen, J., Kiilunen, P., Snåre, H., Alahuhta, J., & Maliniemi, T. (2022). A methodological guide to observe local-scale geodiversity for biodiversity research and management. *Journal of Applied Ecology*, 59(7), 1756–1768.

Hulshof, C. M., & Spasojevic, M. J. (2020). The edaphic control of plant diversity. *Global Ecology and Biogeography*, 29(10), 1634–1650. https://doi.org/10.1111/geb.13151

Hunter Jr, M. L., Jacobson Jr, G. L., & WEBB III, T. (1988). Paleoecology and the coarse-filter approach to maintaining biological diversity. *Conservation Biology*, *2*(4), 375–385.

Hupp, C. R., & Osterkamp, W. R. (1996). Riparian vegetation and fluvial geomorphic processes. *Geomorphology*, *14*(4), 277–295. https://doi.org/10.1016/0169-555X(95)00042-4

IPCC (2019). Special Report on the Ocean and Cryosphere in a Changing Climate. Intergovernmental Panel on Climate Change. https://www.ipcc.ch/srocc/

IPCC (2021). Climate Change 2021 – The Physical Science Basis. In Climate Change 2021 – The Physical Science Basis: Working Group I Contribution to the Sixth Assessment Report of the Intergovernmental Panel on Climate Change (pp. 35–144). Cambridge University Press, Cambridge. https://doi.org/10.1017/9781009157896.002

IUCN (1994). Guidelines for protected area management categories. IUCN, Gland and Cambridge. https://portals.iucn.org/library/efiles/documents/1994-007-En.pdf

IUCN (2020). WCC 2020 Rec 029 | IUCN Library System. https://portals.iucn.org/library/node/49168

IUCN (2024). 'Unite for Nature' on the path to 2045: A 20-year Strategic Vision for the Union (36 pp.) [Draft Strategic Vision, Congress Decision 147: 20 year Strategic Vision].

Justice, S. (2024). *Geodiversity in nature: Improving natural heritage management;* (EGU24-8489). EGU24. Copernicus Meetings. https://doi.org/10.5194/egusphere-egu24-8489

Karegar, M. A., Dixon, T. H., & Engelhart, S. E. (2016). Subsidence along the Atlantic Coast of North America: Insights from GPS and late Holocene relative sea level data. *Geophysical Research Letters*, *43*(7), 3126–3133. https://doi.org/10.1002/2016GL068015

Kaskela, A. M., & Kotilainen, A. T. (2017). Seabed geodiversity in a glaciated shelf area, the Baltic Sea. *Geomorphology*, 295, 419–435. https://doi.org/10.1016/j.geomorph.2017.07.014

Keith, D. A., Ferrer-Paris, J. R., Nicholson, E., & Kingsford, R. T. (Eds.). (2020). *IUCN Global Ecosystem Typology 2.0: Descriptive profiles for biomes and ecosystem functional groups*. IUCN, Gland. https://doi.org/10.2305/IUCN.CH.2020.13.en

Kiernan, K. (2015). Landforms as sacred places: Implications for geodiversity and geoheritage. *Geoheritage*, 7(2), 177–193. https://doi.org/10.1007/s12371-014-0128-6

Knudson, C., Kay, K., & Fisher, S. (2018). Appraising geodiversity and cultural diversity approaches to building resilience through conservation. *Nature Climate Change*, *8*(8), 678–685. https://doi.org/10.1038/s41558-018-0188-8

Kozłowska, A., & Rączkowska, Z. (2002). Vegetation as a tool in the characterisation of geomorphological forms and processes: An example from the Abisko mountains. *Geografiska Annaler: Series A, Physical Geography*, 84(3–4), 233–244. https://doi.org/10.1111/j.0435-3676.2002.00178.x

Lawler, J. J., Ackerly, D. D., Albano, C. M., Anderson, M. G., Dobrowski, S. Z., Gill, J. L., Heller, N. E., Pressey, R. L., Sanderson, E. W., & Weiss, S. B. (2015). The theory behind, and the challenges of, conserving nature's stage in a time of rapid change. *Conservation Biology*, 29(3), 618–629. https://doi.org/10.1111/cobi.12505

Matthews, T. J. (2014). Integrating geoconservation and biodiversity conservation: Theoretical foundations and conservation recommendations in a European Union context. *Geoheritage*, *6*(1), 57–70. https://doi.org/10.1007/s12371-013-0092-6

Menéndez, P., Losada, I. J., Torres-Ortega, S., Narayan, S., & Beck, M. W. (2020). The global flood protection benefits of mangroves. *Scientific Reports*, 10(1), 4404. https://doi.org/10.1038/s41598-020-61136-6

Miller, S. N., Beier, P., & Suzart de Albuquerque, F. (2024). A test of Conserving Nature's Stage: Protecting a diversity of geophysical traits can also support a diversity of species at a landscape scale. *Philosophical Transactions of the Royal Society A: Mathematical, Physical and Engineering Sciences*, 382(2269), 20230063. https://doi.org/10.1098/rsta.2023.0063

Monge-Ganuzas, M., Guillén-Mondéjar, F., Díaz-Martínez, E., Herrero, N., & Brilha, J. (2024). Geoconservation at the International Union for Conservation of Nature (IUCN). *Philosophical Transactions of the Royal Society A: Mathematical, Physical and Engineering Sciences*, 382(2269), 20230053. https://doi.org/10.1098/rsta.2023.0053

Nature | IPBES secretariat. (n.d.). Retrieved 28 December 2023, from https://www.ipbes.net/glossary-tag/nature

Ohenhen, L. O., Shirzaei, M., Ojha, C., & Kirwan, M. L. (2023). Hidden vulnerability of US Atlantic coast to sea-level rise due to vertical land motion. *Nature Communications*, *14*(1), 2038. https://doi.org/10.1038/s41467-023-37853-7

Olejarz, J., Iwasa, Y., Knoll, A. H., & Nowak, M. A. (2021). The Great Oxygenation Event as a consequence of ecological dynamics modulated by planetary change. *Nature Communications*, *12*(1), 3985. https://doi.org/10.1038/s41467-021-23286-7

Opedal, Ø. H., Armbruster, W. S., & Graae, B. J. (2015). Linking small-scale topography with microclimate, plant species diversity and intra-specific trait variation in an alpine landscape. *Plant Ecology & Diversity*, 8(3), 305–315. https://doi.org/10.1080/17550874.2014.987330

Parks, K., & Mulligan, M. (2010). On the relationship between a resource based measure of geodiversity and broad scale biodiversity patterns. *Biodiversity and Conservation*, *19*, 2751–2766.

Peduzzi, P. (2014). Sand, rarer than one thinks. *Environmental Development*, 11, 208–218. https://doi.org/10.1016/j.envdev.2014.04.001

Pontifical Academy of Sciences (PAS) and the Pontifical Academy of Social Sciences (PASS) (2024). Statement of the Workshop on Indigenous Peoples' Knowledge and The Sciences. https://www.pass.va/en/events/2024/indigenous_peoples/final_statement.html

Reynard, E., & Giusti, C. (2018). The landscape and the cultural value of geoheritage. In E. Reynard & J. Brilha (Eds.), *Geoheritage. Assessment, protection and management* (pp. 147–166). Elsevier, Amsterdam. https://doi.org/10.1016/B978-0-12-809531-7.00008-3

Salles, T., Husson, L., Lorcery, M., & Hadler Boggiani, B. (2023). Landscape dynamics and the Phanerozoic diversification of the biosphere. *Nature*, *624*(7990), 115–121.

Sanderson, E. W., Segan, D. B., & Watson, J. E. M. (2015). Global status of and prospects for protection of terrestrial geophysical diversity: Protection of terrestrial geophysical diversity. *Conservation Biology*, *29*(3), 649–656. https://doi.org/10.1111/cobi.12502

Schmitz, O. J., Wilmers, C. C., Leroux, S. J., Doughty, C. E., Atwood, T. B., Galetti, M., Davies, A. B., & Goetz, S. J. (2018). Animals and the zoogeochemistry of the carbon cycle. *Science*, *362*(6419), eaar3213. https://doi.org/10.1126/science.aar3213

Schrodt, F., Bailey, J. J., Kissling, D., Kenneth Kenneth, Seijmonsbergen, A., Beieri, P., van Beukering, P., Boyd, D., Brilha, J., Carcavilla, L., Dahlin, K., Gill, J., Gordon, J. E., Murray Gray, Grundy, M., Hunter, M. L., Lawler, J. J., Manu Monge-Ganuzas, Royse, K., ... Field, R. (2019). To advance sustainable stewardship, we must document not only biodiversity but geodiversity. *Proceedings of the National Academy of Sciences*, 116(33), 16155–16158. https://doi.org/DOI: 10.1073/pnas.1911799116

Schrodt, F., Santos, M. J., Bailey, J. J., & Field, R. (2019). Challenges and opportunities for biogeography—What can we still learn from von Humboldt? *Journal of Biogeography*, *46*(8), 1631–1642. https://doi.org/10.1111/jbi.13616

Schrodt, F., Vernham, G., Bailey, J., Field, R., Gordon, J. E., Gray, M., Hjort, J., Hoorn, C., Hunter Jr., M. L., Larwood, J., Lausch, A., Monge-Ganuzas, M., Miller, S., Van Ree, D., Seijmonsbergen, A. C., Zarnetske, P. L., & Daniel Kissling, W. (2024). The status and future of essential geodiversity variables. *Philosophical Transactions of the Royal Society A: Mathematical, Physical and Engineering Sciences*, 382(2269), 20230052. https://doi.org/10.1098/rsta.2023.0052

Scorpio, V., Andreoli, A., Zaramella, M., Moritsch, S., Theule, J., Dell'Agnese, A., Muhar, S., Borga, M., Bertoldi, W., & Comiti, F. (2020). Restoring a glacier-fed river: Past and present morphodynamics of a degraded channel in the Italian Alps. *Earth Surface Processes and Landforms*, *45*(12), 2804–2823. https://doi.org/10.1002/esp.4931

Smeaton, C., Hunt, C. A., Turrell, W. R., & Austin, W. E. N. (2021). Marine sedimentary carbon stocks of the United Kingdom's Exclusive Economic Zone. *Frontiers in Earth Science*, 9, 593324. https://doi.org/10.3389/feart.2021.593324

S&P Global (2024). *Natural Capital and Biodiversity: Reinforcing Nature as an Asset* | *S&P Global*. Retrieved 21 December 2024, from https://www.spglobal.com/en/research-insights/featured/special-editorial/natural-capital-and-biodiversity-reinforcing-nature-as-an-asset

Staudt, F., Gijsman, R., Ganal, C., Mielck, F., Wolbring, J., Hass, H. C., Goseberg, N., Schüttrumpf, H., Schlurmann, T., & Schimmels, S. (2021). The sustainability of beach nourishments: A review of nourishment and environmental monitoring practice. *Journal of Coastal Conservation*, *25*(2), 34. https://doi.org/10.1007/s11852-021-00801-y

Steffen, W., Richardson, K., Rockström, J., Schellnhuber, H. J., Dube, O. P., Dutreuil, S., Lenton, T. M., & Lubchenco, J. (2020). The emergence and evolution of Earth System Science. *Nature Reviews Earth & Environment*, *1*(1), 54–63.

Tansley, A. G. (1935). The use and abuse of vegetational concepts and terms. *Ecology*, 16(3), 284–307.

Theobald, D. M., Harrison-Atlas, D., Monahan, W. B., & Albano, C. M. (2015). Ecologically-relevant maps of landforms and physiographic diversity for climate adaptation planning. *PLOS ONE*, *10*(12), e0143619. https://doi.org/10.1371/journal.pone.0143619

Toivanen, M., Hjort, J., Heino, J., Tukiainen, H., Aroviita, J., & Alahuhta, J. (2019). Is catchment geodiversity a useful surrogate of aquatic plant species richness? *Journal of Biogeography*, 46(8), 1711–1722.

Tukiainen, H., & Bailey, J. J. (2023). Enhancing global nature conservation by integrating geodiversity in policy and practice. *Conservation Biology: The Journal of the Society for Conservation Biology*, 37(3), e14024. https://doi.org/10.1111/cobi.14024

Tukiainen, H., Bailey, J. J., Field, R., Kangas, K., & Hjort, J. (2017). Combining geodiversity with climate and topography to account for threatened species richness. *Conservation Biology*, *31*(2), 364–375. https://doi.org/10.1111/cobi.12799

Tukiainen, H., Toivanen, M., & Maliniemi, T. (2023). Geodiversity and biodiversity. *Geological Society, London, Special Publications*, 530(1), 31–47. https://doi.org/10.1144/SP530-2022-107

UNEP (2022). Sand and sustainability: 10 strategic recommendations to avert a crisis. GRID-Geneva, United Nations Environment Programme. Retrieved 21 December 2024, from https://www.unep.org/resources/report/sand-and-sustainability-10-strategic-recommendations-avert-crisis

UNESCO Global Geoparks | UNESCO (n.d.). Retrieved 16 June 2024, from https://www.unesco.org/en/iggp/geoparks/about

UNESCO World Heritage Centre (n.d.). *Anticosti*. UNESCO World Heritage Centre. Retrieved 4 May 2024, from https://whc.unesco.org/en/list/1686/

United Nations (n.d.). *Transforming our world: The 2030 Agenda for Sustainable Development* | *Department of Economic and Social Affairs*. Retrieved 4 May 2024, from https://sdgs.un.org/2030agenda

United Nations Environment Assembly, U. N. (2022, September 20). *UN Environment Assembly 5 (UNEA 5.2) Resolutions*. UNEP - UN Environment Programme. Retrieved 21 December 2024, from http://www.unep.org/resources/resolutions-treaties-and-decisions/UN-Environment-Assembly-5-2

United Nations Environment Programme. (2023). *State of Finance for Nature 2023: The Big Nature Turnaround - Repurposing \$7 Trillion to Combat Nature Loss*. United Nations Environment Programme. Retrieved 21 December 2024, from https://doi.org/10.59117/20.500.11822/44278

Valentine, J. W., & Moores, E. M. (1970). Plate-tectonic regulation of faunal diversity and sea level: A model. *Nature*, *228*(5272), 657–659.

Vernham, G., Bailey, J. J., Chase, J. M., Hjort, J., Field, R., & Schrodt, F. (2023). Understanding trait diversity: The role of geodiversity. *Trends in Ecology & Evolution*, *38*(8), 736–748. https://doi.org/10.1016/j.tree.2023.02.010

Verschuuren, B., Mallarach, J.-M., Bernbaum, E., Spoon, J., Brown, S., Borde, R., Brown, J., Calamia, M., Mitchell, N., Infield, M., & Lee, E. (2021). *Cultural and spiritual significance of nature: Guidance for protected and conserved area governance and management*. IUCN, Gland. https://doi.org/10.2305/IUCN.CH.2021.PAG.32.en

Viles, H. (2020). Biogeomorphology: Past, present and future. *Geomorphology*, *366*, 106809. https://doi.org/10.1016/j.geomorph.2019.06.022

Vogel, B., Woo, K. S., Grunewald, R., Crofts, R., & Stolpe, G. (Eds.). (2018). Global geoheritage - international significance and biodiversity values: Proceedings of the workshop of the IUCN-WCPA Geoheritage Specialist Group and the Federal Agency for Nature Conservation (BfN) at the International Academy for Nature Conservation on the Isle of Vilm, Germany, 4-7 April 2018. Deutschland / Bundesamt für Naturschutz. https://doi.org/10.19217/skr500

von Humboldt, A., & Bonpland, A. (1807). Essai sur la géographie des plantes; accompagné d'un tableau physique des régions équinoxiales, fondé sur des mesures exécutées, depuis le dixième degré de latitude boréale jusqu'au dixième degré de latitude australe, pendant les années 1799, 1800, 1801, 1802 et 1803. Chez Levrault, Schoell, Paris.

Waring, B. G., Álvarez-Cansino, L., Barry, K. E., Becklund, K. K., Dale, S., Gei, M. G., Keller, A. B., Lopez, O. R., Markesteijn, L., Mangan, S., & others. (2015). Pervasive and strong effects of plants on soil chemistry: A

meta-analysis of individual plant 'Zinke' effects. *Proceedings of the Royal Society B: Biological Sciences*, 282(1812), 20151001.

Woo, K. S., Brilha, J., & Casadevall, T. (2022). Justification for the new IUCN programme (Key Geoheritage Areas) for geoheritage conservation in the world. *Geological Society of America Abstracts with Programs*, *54*(5), 378145. https://doi.org/10.1130/abs/2022AM-378145

Woo, K. S., Gordon, J. E., Crofts, R., Diaz-Martinez, E., McKeever, P., & Hill, W. (2015). The role of IUCN protected area categories in the conservation of geoheritage. *Geophysical Research Abstracts*, *17*.

World Bank. (n.d.). *Natural Capital* [Text/HTML]. World Bank. Retrieved 4 May 2024, from https://www.worldbank.org/en/topic/natural-capital

Zarnetske, P. L., Read, Q. D., Record, S., Gaddis, K. D., Pau, S., Hobi, M. L., Malone, S. L., Costanza, J., M. Dahlin, K., Latimer, A. M., Wilson, A. M., Grady, J. M., Ollinger, S. V., & Finley, A. O. (2019). Towards connecting biodiversity and geodiversity across scales with satellite remote sensing. *Global Ecology and Biogeography*, 28(5), 548–556. https://doi.org/10.1111/geb.12887

Zhu, G., Papeş, M., Giam, X., Cho, S.-H., & Armsworth, P. R. (2021). Are protected areas well-sited to support species in the future in a major climate refuge and corridor in the United States? *Biological Conservation*, 255, 108982. https://doi.org/10.1016/j.biocon.2021.108982



INTERNATIONAL UNION FOR CONSERVATION OF NATURE

WORLD HEADQUARTERS Rue Mauverney 28 1196 Gland, Switzerland Tel: +41 22 999 0000 Fax: +41 22 999 0002

www.iucn.org

www.iucn.org/resources/publications

